

CLAYTON COUNTY CONSERVATION

Promote the health and general welfare of the people; to model and encourage preservation, conservation, education and recreation through responsible use and appreciation of our natural resources and cultural heritage.

2023 ANNUAL REPORT



Торіс	Page
Summary	2
Staffing	3
Visitor Numbers	4-7
Camping Numbers	8-15
Public Programs	16
Volunteer Hours	17
Grant Summary	18
Parks & Amenities	19
Resource Management	20
Enforcement Report	21

BOARD MEMBERS

Daryl Landsgard, Chair- St. Olaf (since 2016) Pamela Vaske- Vice-Chair -Strawberry Point (since 2017)

Larry Stone, Secretary- Elkader (since 1999) Gary Kregel, Chair- Guttenberg (since 2015) Natasha Hegmann (since 08/2022)

DIRECTOR

Jenna K. Pollock, Volga- (since 2015)

SUMMARY

In 2023, the Osborne Conservation Center welcomed 5,441 visitors from 7 countries, 31 states, and 54 Iowa counties according to the voluntary guest register. The Motor Mill Historic Site welcomed 1,663 from 22 different states and 6 foreign countries.

Clayton County Conservation Staff offered 381 events, consisting of 640 presentations delivered to 9,080 participants (75% of participants were youth) for total program hours of 556.25. The success of our environmental education program offerings would not be possible without dedicated volunteers and several long-standing cross-agency partnerships. This year we welcomed 77 consistent volunteers, and they contributed over 1,391 hours of service to our organization.

Clayton County Conservation welcomed over 2,732 camping users in 2023, spending a total of 2185 nights in Clayton County. This provided \$35,347.54 back into the budget for maintenance and development needs. The Conservation Board manages 1401 acres which includes seven campgrounds and eighteen areas that are managed for wildlife habitat and recreation opportunities. These areas consist of highly erodible river-bottom ground, reclaimed native prairies, and upland mixed-age forests. Clayton County Conservation Areas have an average corn suitability rating (CSR) of 31.8 with the higher CSR rating being located in floodplains.

Grant money of \$1,764,545 was realized in 2023 to assist with Conservation projects and program improvements. Several of these grant awards were carry-over from previous years for ongoing projects like the Motor Mill Inn Restoration, Motor Mill Interpretation Project: Living History at Motor Mill, the Osborne Campground, and the Pony Hollow Trail Extension.

In 2022, the Conservation Board began restoration of the Motor Mill Inn which was opened to the public in July of 2023. The first guests stayed at the Inn in November of 2023. The Osborne Campground Project also got underway with the project awarded in August of 2023 and earthwork beginning late August 2023.

With several large infrastructure projects underway, the Conservation Board and Staff are turning their attention to the future and considering modifications to operations to continue forward. Staff began visioning and goal setting work sessions in November of 2023. The Conservation Board intends to survey the public once the campground and trail extension projects are complete to reevaluate the public interests.

STAFFING

STAFF MEMBERS-Permanent Full-Time

JENNA POLLOCK – Director MOLLY SCHERF - Office Manager EAN POPENHAGEN- Office Assistant/Director of Sales ZACH DINGBAUM - Park Ranger HUNTER JENSEN - Operations & Maintenance KENNY SLOCUM - Naturalist/Natural Resource Manager ABBEY HARKRADER - Naturalist NICK MOSER – Operations & Maintenance

NON-STAFF MEMBERS - Voluntary Routine Service

PAUL & CATHY MARCOTTE – Exhibit Security/ Opening & Closing PAM & MARK REINIG– Exhibit Security

SEASONAL EMPLOYEES

SUMMER MAINTENANCE – Will Koether, Connor Tricket, Reilly Franzen SUMMER NATURALISTS – Becca Patten, Christian Cutsforth

VOLUNTEERS

Volunteers help the Clayton County Conservation Board and Staff accomplish many achievements. (Statistics shared on page 17 of this report.)

VISITOR NUMBERS

Welcome Center Totals

1,256 Groups of People5,441 IndividualsAverage size of each group: 4 people

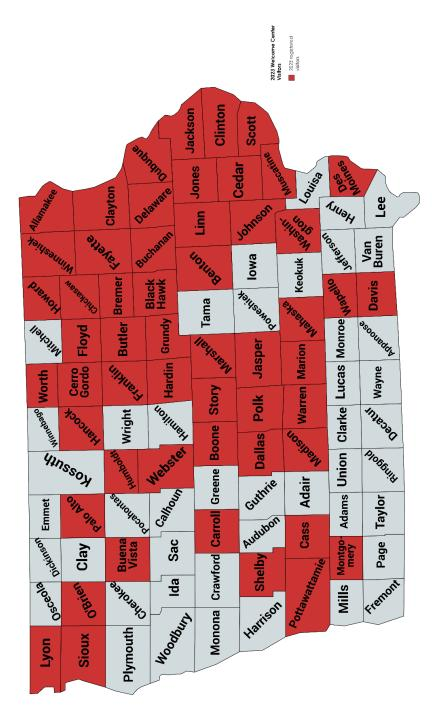
Iowa Visitor Registration

2019: 6,101 2020: 7,012 2021: 8,448 2022: 5,693 2023: 4,616 (85% of total visitors were from Iowa) (See Pages for Maps)

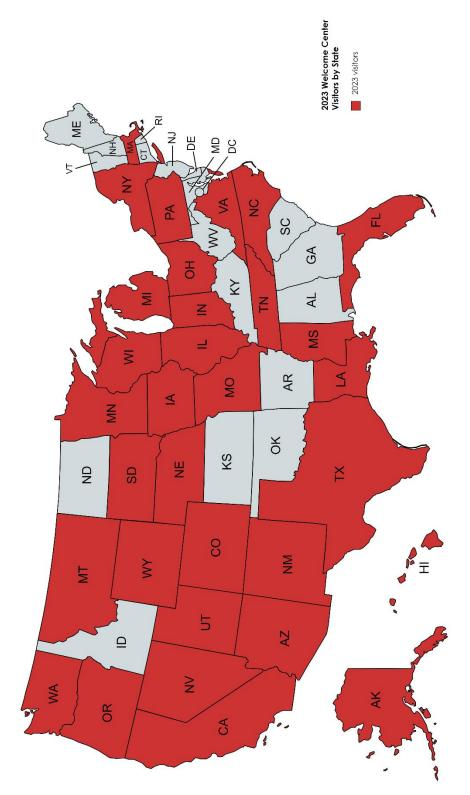
Motor Mill Visitor Registration	Traffic Counter Statistics
2019: 1399	14,294 (April 17-Oct.22)
2020: 805	19,827 (May-October)
2021: 1415	19,592 (April 25 –Nov. 2)
2022: 1067	18,544 (April 12 – Nov. 8)
2023: 1663	20,028 (April 17 – Nov. 7)

Website Unique Visit	or Numbers	<u>CCCB</u>	<u>MMF</u>
2019		102,317	9,379
2020	(new website launched August)	7,178	10,061
2021		19,036	11,555
2022		11,725	10,421
2023		14,853	9,049 (website mod.)

WELCOME CENTER VISITORS BY COUNTY



VISITORS BY STATE

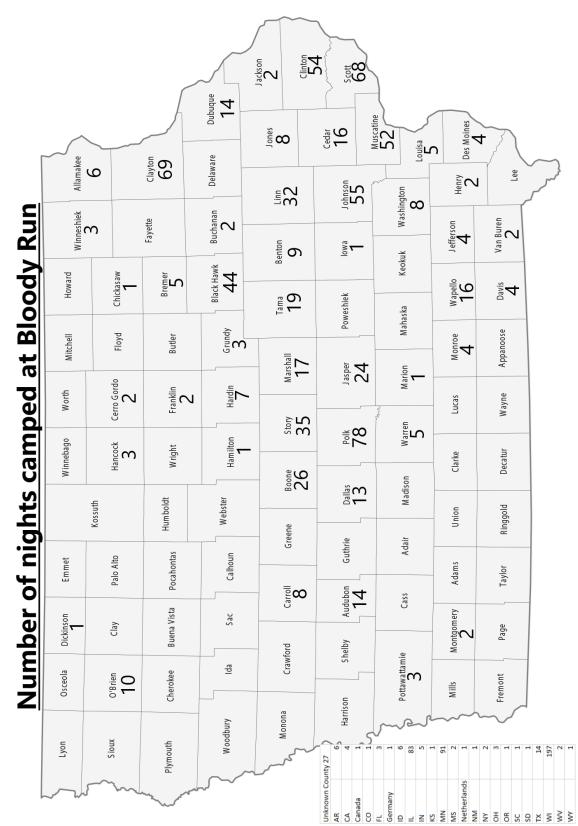


Created with mapchart.net

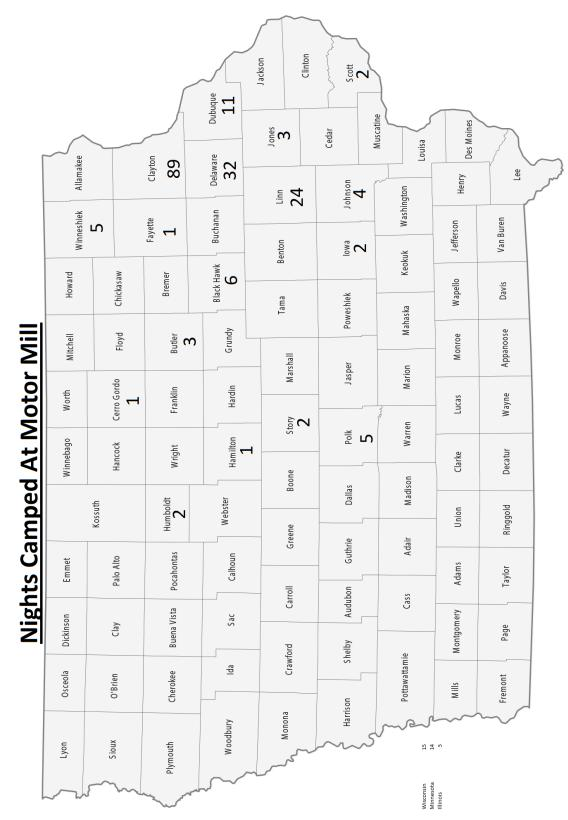


CAMPING NUMBERS

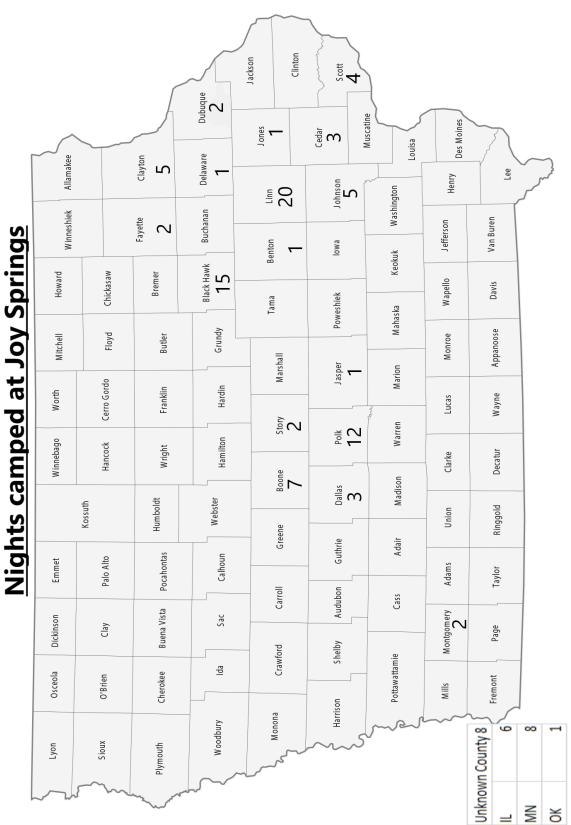
	SUBJECT STREET			A COMPANY AND	THE AREA
Bloody Run Park	Year	# of Users	<u># of Nights</u>	Fees	1219 (23)
1923	2019	572	723	\$ 5,722.00	1,20,20
	2020	1341	1095	\$ 10,974.36	1919 BY BY
12/10/10/10	2021	1546	1305	\$20,660.00	a start of
and the second	2022	1405	1359	\$ 21,432.05	
	2023	1358	1261	\$ 19, 988.54	
Motor Mill Park	Year	# of Users	<u># of Nights</u>	Fees	
	2019	119	163	\$ 1,190.00	
	2020	462	331	\$ 3,325.00	
	2021	315	211	\$ 3,340.00	
	2022	377	206	\$ 3,394.00	
The state	2023	444	229	\$ 3,860.00	
The second					
Joy Springs Park	Year	<u># of Users</u>	<u># of Nights</u>	Fees	
	2019	51	59	\$ 510.00	
	2020	178	99	\$ 1,109.00	
	2021	222	123	\$ 1,885.00	
	2022	238	121	\$ 1,895.00	
	2023	132	92	\$ 1,672.00	38
Buck Creek Park	Year	# of Users	# of Nights	Fees	
	2019	51	38	\$ 255.00	
	2020	98	83	\$ 525.00	
	2021	48	34	\$ 516.00	
	2022	61	45	\$ 699.00	
	2023	72	47	\$ 763.00	
Friedens Park	Year	# of Users	<u># of Nights</u>	Fees	
States - The State	2019	55	32	\$ 275.00	
Statistics and	2020	126	105	\$ 415.00	
	2021	83	65	\$ 1,021.00	10 10
	2022	109	81	\$ 1,315.00	the second
	2023	178	120	\$ 1920.00	
Big Spring	Year	# of Users	<u># of Nights</u>	Fees	
	2019	183	191	\$ 915.00	A 2.5
	2020	403	269	\$ 1,340.00	Children I
	2021	399	325	\$ 5,187.00	
	2022	460	360	\$ 5,859.00	
	2023	548	436	\$ 7,144.00	ALC: N
Total	Year	# of Users	<u># of Nights</u>	Fees	Firewood
	2019	1031	1206	\$ 8,867.00	
	2020	2608	1982	\$ 17,688.36	
STAR REAL	2021	2613	2063	\$ 32,609.00	
	2022	2638	2160	\$ 34,414.05	
4.7 5.2	2023	2732	2185	\$ 35,347.54	\$2,646.81



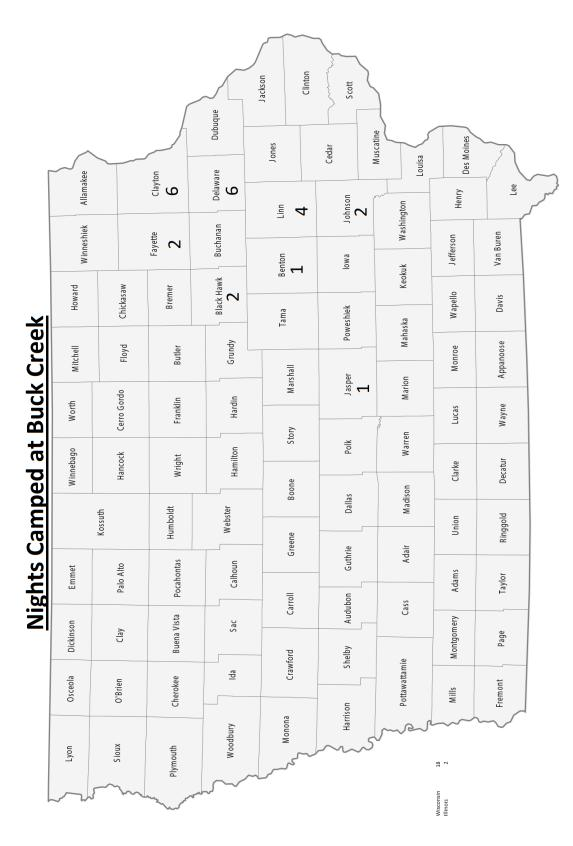
CAMPING MAP – BLOODY RUN



CAMPING MAP – MOTOR MILL



CAMPING MAP – JOY SPRINGS

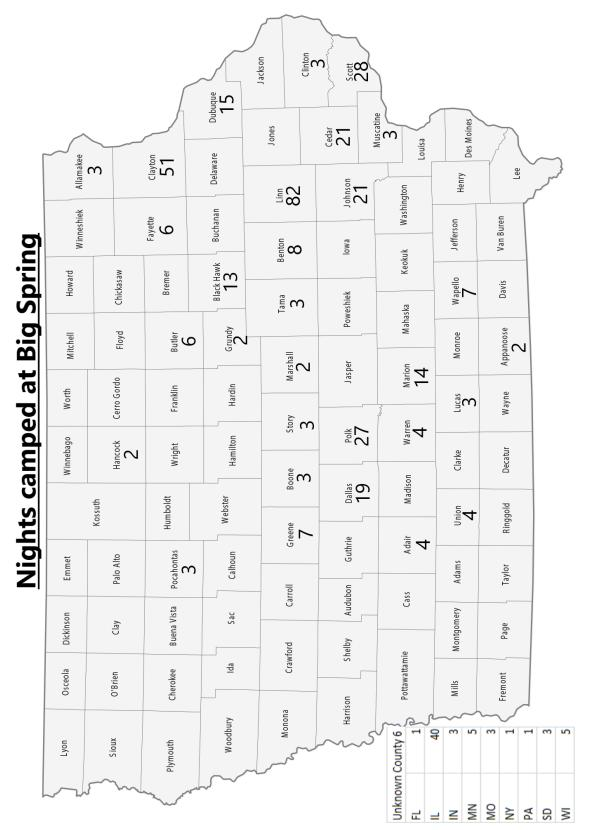


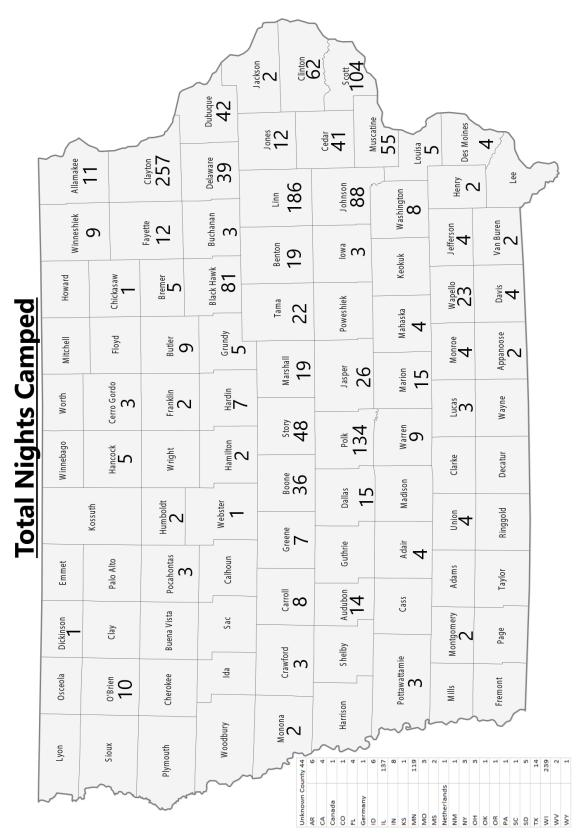
CAMPING MAP – BUCK CREEK

CAMPING MAP - FRIEDENS

			ſ	ant	Jackson Clinton	Notes)			
ſ	e		E.	Dubuque	Jones	Cedar Muscratine	Louisa	Des Moines	$\overline{}$	~
-	Allamakee		Clayton 37	Delaware	24	no Annson	Washington	Henry	Lee	مم مسمو
S	Winneshiek		Fayette	Buchanan	Benton	lowa		J efferson	Van Buren	
den'	Howard	Chickasaw	Bremer	Black Hawk	Tama B	shiek	a Keokuk	Wapello	Davis	
Nights camped at Frieden's	Mitchell	Floyd	Butler	Grundy		Poweshiek	Mahaska 4	Monroe	Appanoose	
d at	W orth	Cerro Gordo	Franklin	Hardin	Marshall	Jasper	Marion	Lucas	Wayne	
mpe	Winnebago	Hancock C	Wright	Hamilton	Story 6	12 Polk	Warren	Clarke	Decatur	
ts ca	Ň	Kossuth	Humboldt	Webster 1	Boone	Dallas	Madison	Union	Ringgold D	-
ght					Greene	Guthrie	Adair		Ring	-
Ï	Emmet	Palo Alto	Pocahontas	Calhoun	Carroll		ss	Adams	Taylor	
	Dickinson	Clay	Buena Vista	Sac		Shelby Audubon	Cass	Montgomery	Page	
	Osceola	0'Brien	Cherokee	Ida	Crawford 3		Pottawattamie	Mills	Fremont	
	Lyon	Sioux	Plymouth	Woodbury	Monona	Harrison	mar	Unknown County 3	1 1	1
		r m	and the second s					Unknow	WN II	SD WI

CAMPING MAP – BIG SPRING





CAMPING MAP – ALL AREAS

PUBLIC PROGRAMS

Environmental Education Programs presented by the Clayton County Naturalists and Osborne Staff are tracked by the format shown below (Table). For the purpose of the Annual Report, totals have been calculated for each category pertinent to this report. There are several specialty programs held at Clayton County Conservation Parks/Areas that may or may not be led by our Naturalists and Staff but are listed below the table to show their impact on the Clayton County Community.

Carollina		Prog	am	Demograp	hics]	Participar	nts
Program Year	Events	Type Title	Presentations	School/Town	Grade	Youth	Adults	Group Hours
2017	421	Constant.	754		and the state	10,910	2,608	632.75
2018	396	and when	705	S Strate Line	stal Shi	10,544	7,743	623.85
2019	424	and a	792			11,921	2,911	681
2020	174		327	AND NE		5,175	1,463	242.5
2021	292		479			6,040	1484	464.75
2022	413		656	The State Sa	- 24	7,921	2,118	596.95
2023	381	No and	640		1	6,812	2,268	556.25

Heritage Days

Estimated people: 2,500

Hunter Education Classes

June Internet Field Day (12) & August Full Course (22) Students 34 Instructors 16

Deer Hunter Registration

Turkey Hunter Registration

23 Deer Hunters Registered4 Turkey Hunters Registered

Blog Post	Views 2023	1 1253
Blog Title & Date Published	Number of Views	Blog Visitors
The Great Honeysuckle Hunt of 2023 Feb. 2023	85	68
The Other CWD April	110	93
Fires & Floods May 2023	81	69
The Naturalist in your Pocket June 2023	91	75
KAGPAI July 2023	287	215
The Worth of Weeds Sept. 2023	79	60
The Greatness of Grasses Nov. 2023	58	51
Winter Sowers Bring May Flowers Dec. 2023	37	36
Totals	828	667

VOLUNTEER HOURS

Volunteers assist the Clayton County Conservation Board and Staff by volunteering their time to help present Environmental Education programs, guide at Motor Mill, clean-up projects, Hunter Education Classes, Fishing Clinics, Heritage Days, Iowa Room Staffing, Bluebird House building, Fishing Pole maintenance, and many more projects. Without our dedicated volunteers, we wouldn't be able to achieve success.

Total Volunteer Hours

	Vol	lunteers
Program Year	# of Volunteers	Volunteer Hours
2019	233	2,420
2020	105	1,282.75
2021	205	2,193.5
2022	253	2,331.5
2023	77	1,391

Public Program Volunteers

	Volunt	eers
Program Year	# of Volunteers	Volunteer Hours
2019	195	920
2020	72	186.5
2021	172	994
2022	211	1,201.5
-2023	48	199

Motor Mill Volunteers

	Vo	lunteers
Program Year	# of Volunteers	Volunteer Hours
2019	38	1,500
2020	33	1,096.25
2021	33	1,199.5
2022	42	1,130
2023	29	1,192

GRANTS

Grant	Item	Amount	Received	Expended
Foundation for Future	Living History MM Phase 1	\$1,000	May-23	Dec-23
Upper Mississippi Gaming Corp.	Living History at Motor Mill	\$50,000	Oct-22	Dec-23
Upper Mississippi Gaming Corp.	Living History at Motor Mill	\$35,000	Oct-23	Dec-23
McElroy Trust	Motor Mill Field Trip Interpretation	\$5,000	Oct-22	Dec-23
Silos & Smokestacks	Living History MM Phase 1	\$8,945	Nov-22	Dec-23
Iowa Great Places	Motor Inn	\$328,000	Dec-22	Dec-23
Rural Heritage Revitalization	Motor Inn	\$125,000	Jun-21	Dec-23
Upper Mississippi Gaming Corp.	Motor Inn	\$125,000	Oct-21	Dec-23
Destination Iowa	Osborne Campground	\$345,000	Mar-23	partial
Upper Mississippi Gaming Corp.	Osborne Campground	\$149,600	Oct-21	partial
LAWCON	Osborne Campground	\$125,000	Jul-21	partial
Foundation for the Future	Canine Enhancement & Programming	\$1,000	May-23	Dec-23
ΙΑ ΤΑΡ	Pony Hollow Trail Extension	\$192,000	May-21	
Wellmark	Pony Hollow Trail Extension	\$100,000	Aug-21	partial
Black Hills Energy	Pony Hollow Trail Extension	\$3,000	Oct-23	
IA TAP	TRRC Trail Extension	\$171,000	May-22	
Total		\$1,764,545		

Managed Areas and Amerities American Comping C			Clayton County Conservation											
Acres Acres <th< th=""><th></th><th></th><th></th><th></th><th></th><th></th><th></th><th></th><th></th><th></th><th></th><th></th><th></th><th></th></th<>														
Frindpertry (East) 200 3716 Gett Rive (Road, Guttenberg, M, 20032 K <th></th> <th>Acres</th> <th>Address</th> <th>gniqmeD</th> <th></th> <th></th> <th></th> <th></th> <th>Playground</th> <th>Restroom</th> <th></th> <th>Distance From</th> <th></th> <th>Round Trip From</th>		Acres	Address	gniqmeD					Playground	Restroom		Distance From		Round Trip From
r 173 3666. Milvuile Read, Guttenberg, IA, 52053 1 1 1 1 2 2 3 1 2 2 3 2 1 2 2 3 2 3 <td>Becker Property (East)</td> <td>200</td> <td>0 37160 Great River Road, Guttenberg, IA, 52052</td> <td>×</td> <td></td> <td></td> <td>×</td> <td></td> <td></td> <td></td> <td></td> <td>32 mi</td> <td>60 mi</td> <td></td>	Becker Property (East)	200	0 37160 Great River Road, Guttenberg, IA, 52052	×			×					32 mi	60 mi	
yPann 133 (237b) Stability, Marquette, IA, 23137 X <td>Becker Property (West)</td> <td>173</td> <td>3 36061 Millville Road, Guttenberg, IA, 52052</td> <td>×</td> <td></td> <td>×</td> <td></td> <td></td> <td></td> <td></td> <td></td> <td>29.8 mi</td> <td>59.6 mi</td> <td></td>	Becker Property (West)	173	3 36061 Millville Road, Guttenberg, IA, 52052	×		×						29.8 mi	59.6 mi	
Campground Dest/12th St, Marquette, IA, 52157 K <td>Bloody Run</td> <td>135</td> <td>Marquette, IA, 52157</td> <td>×</td> <td></td> <td>×</td> <td>×</td> <td>×</td> <td></td> <td></td> <td></td> <td>26.2 mi</td> <td>52.4 mi</td> <td></td>	Bloody Run	135	Marquette, IA, 52157	×		×	×	×				26.2 mi	52.4 mi	
Image: configure config	Front Campground		sth St, Marquette, IA, 52157	×		×		×						
Campgound Compgound Compgound Compgound No	Middle Campground			×		×	×	×		^				1
Creek 103 323rd St, Gamavillo, IA, S2049 x <	Back Campground			×		×	×	×		×				
en Ridge 2 13681. Chicken Ridge Road, Ekader, IA, S2043 N <	Buck Creek	103	Garnavillo, IA, 52049				×	×		×		17.2 mi	34.4 mi	
intervent intervent <t< td=""><td>Chicken Ridge</td><td>2</td><td>2 19681 Chicken Ridge Road, Elkader, IA, 52043</td><td></td><td></td><td></td><td></td><td>×</td><td></td><td></td><td></td><td>1.8 mi</td><td>3.6 mi</td><td></td></t<>	Chicken Ridge	2	2 19681 Chicken Ridge Road, Elkader, IA, 52043					×				1.8 mi	3.6 mi	
throw1112.254 Missispip Rd, Guttenberg, IA, S2043xx </td <td>(Elkader Wetland Project) 2 Site</td> <td>24</td> <td>4 West of 13/East of 13 Oxbow-DNR Owned/CCCB Managed</td> <td></td> <td></td> <td></td> <td></td> <td></td> <td></td> <td></td> <td></td> <td>5.4 mi</td> <td>10.8 mi</td> <td>•</td>	(Elkader Wetland Project) 2 Site	24	4 West of 13/East of 13 Oxbow-DNR Owned/CCCB Managed									5.4 mi	10.8 mi	•
encloant is loc is is loc is loc loc <thloc< th=""> <thloc< th=""></thloc<></thloc<>	Frenchtown	11		×	×		×	×		<u> </u>	~	27.4 m	54.8 mi	~
Offige 90 3771 Alpha Ave, Strawberry Point, M, S2056 x	Frieden's Park	3		×	×		×	×		×		12.3 mi	24.6 mi	
Fen 20 Aspen Ave, Postville, IA, 52162 A	Joy Springs	96	52076	×			×	×				13.3 mi	26.6 mi	
Imiliation ISS Bound of the Turkey River X X	Kleve Fen	29	e, Postville, IA,									28.1 mi	56.2 mi	
r Mil South Side South of the Turkey River x	Motor Mill	155		×	×	×	×	×		×	×	6.4 mi	12.8 mi	
me Archery Range j j k	Motor Mill South Side		South of the Turkey River	×		×						6.2 mi	12.4 mi	
me Canoe Access 29576 HWY 13, Elkader, IA, S2043 M<	Osborne Archery Range		VY 13, Elkader, IA,			×				×	×	1 mi	2 mi	
me Hunter Ed Course 2498 HWY 13, Elkader, IA, 52043 Mode K	Osborne Canoe Access		VY 13, Elkader, IA,		×		×					.04 mi	0.8 mi	
me Pond 294SB HWY 13, Elkader, IA, 52043 me P x	Osborne Hunter Ed Course		/Y 13, Elkader, IA,			×						.04 mi	0.8 mi	
Ine Quarty 29578 HWY 13, Elkader, IA, 52043 Ine Quarty Ine Quarty <td>Osborne Pond</td> <td></td> <td></td> <td></td> <td></td> <td>×</td> <td>×</td> <td>×</td> <td>×</td> <td>×</td> <td>2 x</td> <td>.8 mi</td> <td>1.6 mi</td> <td></td>	Osborne Pond					×	×	×	×	×	2 x	.8 mi	1.6 mi	
Inter Disc Golf Course 29498 HWV 13, Elkader, IA, 52043 Image I	Osborne Quarry											0.4 mi	0.8 mi	L)
The Consertation Center3002982 Osborne Rd, Elkader, IA, 52043MMM	Osborne Disc Golf Course					×						.04 mi	0.8 mi	,
dock Access ROW 3559, Osterdock, IA (1) (2)<	Osborne Conseration Center	300	0 29862 Osborne Rd, Elkader, IA, 52043			×		×	×	×	4 ×			
ant Ridge Wildlife Area 88 40062 C9Y Holy Cross, IA x x x x x x x 3 x 10 33.5 mi Hollow Trail 4 Miles 26184 HWY 13, Elkader, IA, 52043 x x x x x 10 10 10 Vieworial Preserve 4 Miles 26184 HWY 13, Elkader, IA, 52043 x x x x x 10 10 Vieworial Preserve 2 Strawberry Point 10 20195 Strawberry Point Rd, Elkader, IA, 52043 x x x x x x 4 4 Viewer Park 10 20195 Strawberry Point Rd, Elkader, IA, 52043 x x x x x x x 4 4 Viewer Park 10 20195 Strawberry Point Rd, Elkader, IA, 52043 x x x x x x x x x x x 4 4 x Viewer Park 10 2 28807 Buchanan Street, Volga, IA, 52077 x x x x x x x x x	Osterdock Access	ROW	3559, Osterdock, IA		×		×	×				25.4 mi	50.8 mi	
Hollow Trail A Miles 26184 HWY 13, Elkader, IA, 52043 Image: Constraint of the state of	Pleasant Ridge Wildlife Area	88	8 40062 C9Y Holy Cross, IA	×								33.5 mi	67 mi	
Vlemorial Preserve 49 Northeast of Motor Mill 6.5 mil 8 Pines 2 Strawberry Point 9 0 <td< td=""><td>Pony Hollow Trail</td><td>4 Miles</td><td>26184 HWY 13, Elkader, IA, 52043</td><td></td><td></td><td>×</td><td>×</td><td>×</td><td></td><td></td><td></td><td>10 mi</td><td>10 mi</td><td></td></td<>	Pony Hollow Trail	4 Miles	26184 HWY 13, Elkader, IA, 52043			×	×	×				10 mi	10 mi	
Pines 2 Strawberry Point 4 9 10 10 20195 Strawberry Point Rd, Elkader, IA, 52043 9 8 8 8 8 8 8 8 9 9 9 9 9 9 9 13 9 13 <	Retz Memorial Preserve	45	9 Northeast of Motor Mill									6.5 mi	13 mi	
y River Park 10 20195 Strawberry Point Rd, Elkader, IA, 52043 x	Stone Pines	. 1	2 Strawberry Point											
i Pines 22 28807 Buchanan Street, Volga, IA, 52077 A X X X X X X X X X X X X X X X X X X	Turkey River Park	10	awberry Point Rd, Elkader, IA,		×		×	×		×	×	4.8 mi	9.6 mi	
1401 Managed	Volga Pines	22	-				×					7.7 mi	15.4 mi	
	Total	1401		\neg	-	\neg	_				_			

PARKS & AMENITIES

NATURAL RESOURCE MANAGEMENT REPORT

Seedings & Plantings

acre of enhancement seeding at Motor Mill Historic Site
 acres of enhancement seeding at Osborne Park
 acres seeded at Becker West Wildlife Area
 5 acres interseeding at Bloody Run County Park
 species hand-collected from remnant prairie sites

Prescribed Burns

4 acres (timber, spring), Bloody Run County Park 14 acres (prairie, fall), Becker East Wildlife Area 9 acres (prairie, spring/fall, timber, fall), Motor Mill Historic Site 27 acres (timber, spring/fall, prairie, fall), Becker West wildlife area 12 acres (prairie, spring), Osborne Park

Forest Stewardship

5 acres at Osborne Park 3 acres at Becker West Wildlife Area 3 acres at Motor Mill Historic Site

Invasive Species Control

11.5 acres honeysuckle treatment at Osborne Parkfledgl3 acres crown vetch treatment at Osborne Park2 acres Sericea lespedeza treatment at Osborne Park2 acres wild parsnip treatment at Osborne Park1 acre Reed Canary Grass treatment at Motor Mill Historic Site2 acres buckthorn/honeysuckle treatment at Bloody Run County Park10 acres Multiflora Rose treatment at Becker West Wildlife Area

Rare, Threatened, and Endangered Species Documentation

Cerulean Warblers (Bloody Run County Park) Ruffed Grouse (Bloody Run County Park) Rusty Patch Bumblebee (Becker West Wildlife Area) Jeweled Shooting Star (Location undisclosed) Round-Stemmed False Foxglove (Location undisclosed)



<u>Bluebird Boxes</u> 62 boxes monitored across county 56 Bluebird nests recorded 58 bluebirds fledged

<u>Bald Eagle Nests</u> Nest 257 (Roberts Creek State Preserve): Unsuccessful

Nest 903 (Osborne Park): 1 fledgling

ENFORCEMENT REPORT

Patrol of County Parks

- Register campers
- Public Relations
- Environmental and Laws Education
- Investigate incidents/complaints in the parks
- Check for hunting, fishing and navigation violations
- Assist State Conservation Officers during hunting seasons
- Checked **34** Fishing Licenses
- Checked **58** Hunting Licenses

Call types and numbers:

Traffic	11
Assist Motorists	3
Animal Call	3
Medical	1
Building Alarm	1
Underage Drinking	0
Fireworks Complaint	0
Fishing Violations	0
ATV Violations	0
Trespass	0
Navigation Checks	0

Suspicious Activity/Person	1
Vandalism	0
Trapping Violations	0
Fight/Assault	1
Dog Complaint	2
Missing Person	3
Welfare Check	3
Hunting Violations	0
Building Struck with Bullet	0
Law Calls/Questions	7
Wanted Person	0

*4 Handled from home or while not "on duty"

Total Number of Calls—36

Assists From Other Agencies

Agency	Number of Assists
<u>Mar-Mac</u>	1
Clayton Count	<u>y 8</u>
Iowa DNR	1
Strawberry Pc	oint <u>0</u>
Elkader	<u> </u>

TOTAL 11

CLAYTON COUNTY CONSERVATION BOARD 29862 Osborne Road Elkader, IA 52043 563.245.1516 cccb@claytoncountyia.gov www.claytoncountyconservation.org

MISSION: To promote the health and general welfare of the people; and to model and encourage preservation, conservation, education and recreation through responsible use and appreciation of our natural resources and cultural heritage.

